

Critical Success Factors of the ReefTEMPS sensors-oriented environmental information system for a real operationality.

Fiat Sylvie, Régis Hocdé, David Varillon, Antoine de Ramon N'yeurt, Jérôme Aucan

▶ To cite this version:

Fiat Sylvie, Régis Hocdé, David Varillon, Antoine de Ramon N'yeurt, Jérôme Aucan. Critical Success Factors of the ReefTEMPS sensors-oriented environmental information system for a real operationality.. Geospatial Sensing Conference, Sep 2019, Münster, Germany. ird-03245731

HAL Id: ird-03245731 https://ird.hal.science/ird-03245731

Submitted on 2 Jun 2021

HAL is a multi-disciplinary open access archive for the deposit and dissemination of scientific research documents, whether they are published or not. The documents may come from teaching and research institutions in France or abroad, or from public or private research centers.

L'archive ouverte pluridisciplinaire **HAL**, est destinée au dépôt et à la diffusion de documents scientifiques de niveau recherche, publiés ou non, émanant des établissements d'enseignement et de recherche français ou étrangers, des laboratoires publics ou privés.



Presentation

Sylvie FIAT UMR ENTROPIE IRD

Team collaboration

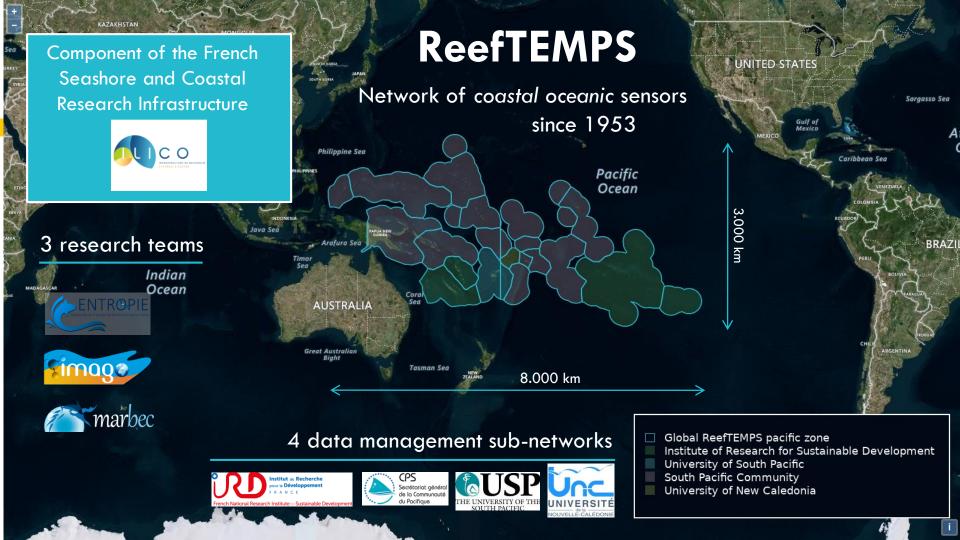
Régis Hocdé, David Varillon, Antoine De Ramon N'Yeurt, Jérôme Aucan Critical Success Factors of the

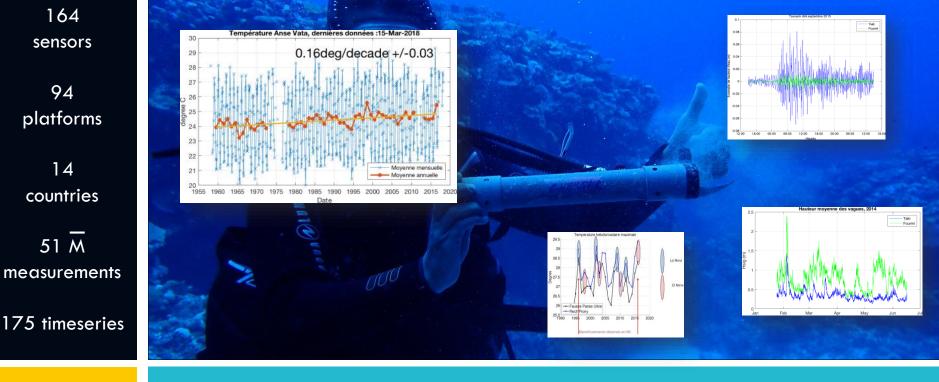
ReefTEMPS

sensors-oriented environmental information system for a real operationality









175 timeseries More than 60 years of data collection History > Temperature, sea pressure, salinity, wave, turbidity, conductivity physical > Global warming, Lagoon water circulation, Tsunamis, Coral bleaching, Algae parameters proliferation, decision manager

164

sensors

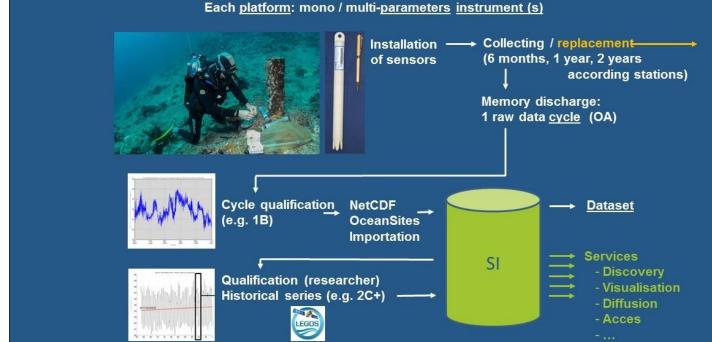
94

platforms

14

countries

51 M



measurements per year (exponential growth) Live Data cycle 60s / 30mins acquisition > Data qualification includes manual and automatic controls

72

sensors in

activity

±70

data imports

per year

+5 M

rates

> NetCDF following Climate and Forecast (CF) Convention and OceanSites Data Format Reference



Metadata and dataset identified by DOIs

Reference in international catalogs

Open and normalized

Open source based software



Findable

- Ensure data continuity in a virtual warehouse or data center logic
- Diffuse data in catalogs



Accessible

• Make data accessible and validated to the community

Interoperable

- Be interoperable and provide data to data warehouses
- France Ex: CORIOLIS
- Europe Ex: SeaDataNet,
- South Pacific region, International Ex: SOPAC, PI-GOOS, IMOS

How to cite 6

Reusable

- Produce and disseminate maps and indicators
- Clear and accessible data usage licence

Data dissemination

Objectives

Understandable

> NetCDF, WMS, WFS, SOS, CSW, CSV, raw images access formats availables

- formats for (all kind Compliance with FAIR data practices of) researchers

POSTGRES POSTGIS

THREDDS

Python ws

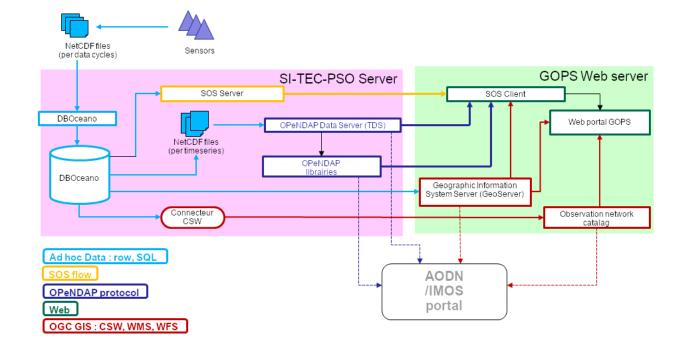
Geonetwork

Geoserver

Constellation

52North SWC

Liferay

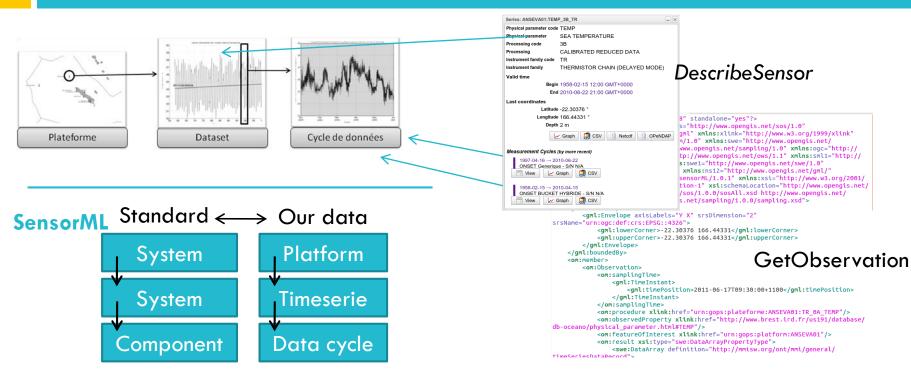


Information system design v.1 - 2010

- > AODN portal is the Australian Ocean Data Network
- > Standards and Open sources software deployed as a Server/Client architecture



SOS v.1

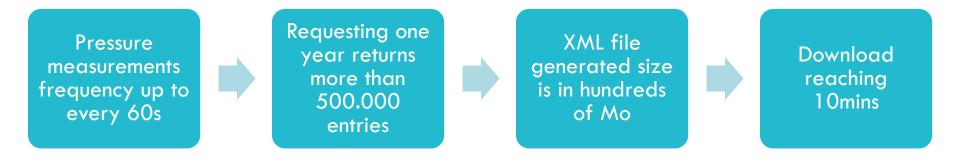


Geospatial sensing conference, September 3rd, 2019



SOS v.1 - GetObservation

SOS Server limitation of the request set to 1 year





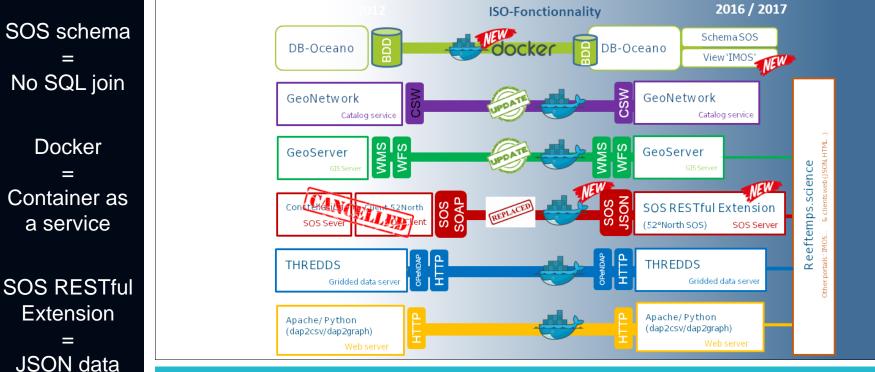
Strength & Weakness SOS v.1

Strength

- Findable
 - Well referenced
- Accessible
 - → Data easy to get

Weakness

- Interoperable
 - x SOS mapping
- Reusable
 - x Response time



Information system design v.2 – 2016/2017

SEANOE

Docker

a service

> Architecture made as services consumed by ReefTEMPS data portal

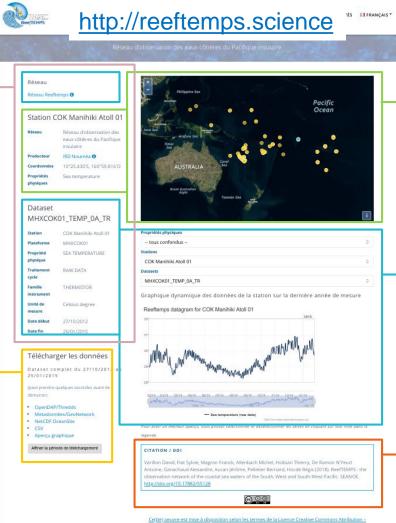
National > SEANOE is a publisher of scientific data in the field of marine sciences. It is reference managed by the ODATIS data center of France's Earth System research

Metadata Norm CF & OceanSites & RSS news

Open DATA

Download and

dynamic access



Data Discovery OGC Services

Data Discovery SOS API

Dataset DOI, Archive download (SEANOE)
& License

Ce(tte) geuvre est mise à disposition selon les termes de la Licence Creative Commons Attribution – Partage dans les Mêmes Conditions 4.0 International.



SOS v2

- SOS v1 was too permissive
- Offering as physical parameter instead of platform prevented us from using 52North client solution
- SOS v2 is more explicit



REST API

- XML generation is too expensive
- XML download is too heavy
- JSON is a better data exchange format.
- XML is a better document exchange format.
- REST is easy of implementation
- JSON is easy to read



SQL SCHEMA FOR SOS

- Ad hoc database is to be kept
- SQL Join are heavy with volumetry
- SQL Views are the same
- Materialized views are an option
- Duplication of data in dedicated SOS schema is fast



OPEN DATA ACCESS

- No user identification required
- No delay due to id validation
- No permission to ask
- Users will get used to using a DOI for data used in publication
- Seamless interface



MANY WAYS

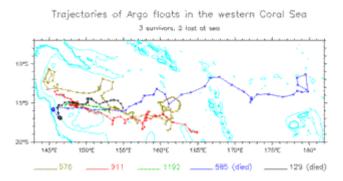
- Oceanograph physicists can use NetCDF
- Sensor Information systems can use SOS
- Ecologists (among others) can understand CSV
- Catalogs can browse CSV
- Geo Catalogs can browse GIS
- People can have a quick look at the data on images
- Remote systems can listen to data publications updates
- As in marketing strategy, the implementation of services competing with SOS leads to an increase in the attractiveness and use of SOS

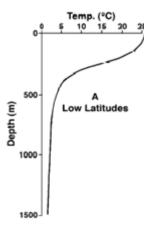
Conclusion

How to cite 6

Varillon David, Fiat Sylvie, Magron Franck, Allenbach Michel, Hoibian Thierry, De Ramon N'Yeurt Antoine, Ganachaud Alexandre, Aucan Jérôme, Pelletier Bernard, Hocdé Régis (2018). ReefTEMPS: The Pacific Island coastal ocean observation network. SEANOE. https://doi.org/10.17882/55128

More usages / visits / citations





More datas and types of data



Future

- From timeseries to series
- □ NoSQL ?

□ Big Data ?

- Integration of profile data is ready to go
- Document oriented = direct insertion of netcdf files?
- Handling exponential growth of data





http://reeftemps.science













